

By John Aitken

Level 9 and 10 League or Step 5 and 6 Non-League Pyramid



This League is part of levels 9 to 10 or 5 to 6 on the FA Non-League Pyramid, Step 5 of the National League or Level 9 on the Pyramid League System to the Southern League Division One Central or South West.

Step 6 of the National League or Level 9 on the Pyramid League System are promoted to level five within their leagues or with leagues outside that are affiliated to the league

The symbols are:



- Wessex League Premier Division (Level 9)
- 27 Wessex League Division One (Level 10)

Premier Division

This is Step 5 League leading to the Southern League Division One South

AFC Portchester

Ground - Wicor Recreation Ground, Cranleigh Road, Portchester Fareham, PO16 9DP

Telephone: 07563 076287

Founded: 1971

Capacity: 2,000 (100 Seated)
Team Nickname: Potchy



Driving to the Ground



Leave the M27 Motorway at Junction 11 and follow the signs to Portchester into Portchester Road, carry on to the Cornway Lane roundabout, take the third exit into Cornaway Lane, at the T junction turn right into Cranleigh Road and follow this road to the end with the entrance to the ground on the right.

Public Transport





11 minutas

Train to **Porchester Railway Station** walk down Station Road then at the roundabout turn right into West Street then through the next roundabout till you come to the Seagull pub then turn left walk down to the bottom of Cornaway Lane then turn right follow it to the bend then walk across the park to the ground



Admission

Adults £5 OAP's/Students £3 Under 16's £2

AFC Stoneham

Ground - Stoneham Lane Football Complex, Stoneham Lane, Eastleigh SO16 2PA

Telephone: 07841 696579

Founded: 1919

Capacity: 1,500 (120 Seated)
Team Nickname: Purples

Driving to the Ground



Leave the M27 at Junction 5 (Southampton Airport) and travel north into Stoneham Lane, past the back of Eastleigh Football Club. At the first roundabout, take the first exit then turn left into Stoneham Lane, after passing Eastleigh Football Club and going under the Motorway, the complex is immediately on the left.













4 minutes

Train to **Southampton Parkway Railway Station** from there take the **Bluestar 2 bus** to Eastleigh (Stoneham Lane, Trojans Sports Club), then continue along Stoneham Lane, going under the M27 and ground on left after 4 minutes.

Admission

Adults £5 OAP's/Students £3 Under 16's £2

Alresford Town

Ground - Arlebury Park The Avenue Alresford SO24 9EP

Telephone: 01962 735100

Founded: 1898

Capacity: 1,700 (100 Seated)
Team Nickname: The Magpies

Driving to the Ground



Take the A31 to the Cricketer's roundabout from the West/North take the second exit and from the south first exit and the entrance to the ground is on the left across from the school















61



4 minutes

Train to **Winchester Railway Station** then walk over to the bus stop take the **Stagecoach South WPR bus** to the bus station and then from stance 8 take the **Stagecoach South 64 bus** to New Alresford at the Dean on West Street walk straight down the ground is on the right beside the caravan park across from the school



Admission

Adults £5 OAP's/Students £3 Under 16's £2

Baffins Milton Rovers

Ground - Langstone Harbour Sports Ground Eastern Road Portsmouth PO3 5LY

Telephone: 07768 277489

Founded: 2011

Capacity: 2,000 (150 Seated)
Team Nickname: Rovers

Driving to the Ground



From M27/A27 take Eastern Road (A2030) exit and at the roundabout take the third exit from the east and first exit from the west towards city centre. The ground is on the left at the first set of traffic lights into Kendall Wharf Road and the ground is front of you.



Public Transport





8 minutes

Train to **Hilsea Railway Station** then walk up to Norway Road and then take a right and go straight on through two roundabouts till the end of the road then walk straight on into Eastern Road and the ground is to the right of the cricket ground.

Admission

Adults £5 OAP's/Students £3 Under 16's £2

Bemerton Heath Harlequins

Ground - Moon Park, Western Way, Bemerton Heath, Salisbury SP2 9DP

Telephone: 01722 331925

Founded: 1989

Capacity: 2,100 (250 Seated) **Team Nickname:** Harlequins



Driving to the Ground



From the West take the A36 and the entrance to the ground is on the left and just up the lane to the ground which will be on the right into Pembroke Road. As the road bears round to the right, proceed straight on into Western Way and the ground is located at the end of the road.

From the east take the A30 till you get to Salisbury and take the fifth exit onto Wilton Road and go straight on at the next two roundabouts Just before crossing the railway bridge, turn right into Roman Road then immediately left into Pembroke Road. As the road bears round to

the right, proceed straight on into Western Way and the ground is located at the end of the road.



Public Transport











Train to Salisbury Railway Station then take Salisbury Red 1 bus they drop you of at Pulman Road then walk back and take a left into Western Way and the ground is at the end of the road.

Admission

Adults £5 OAP's/Students £3 Under 16's £2

Blackfield &

Ground - Gang Warily Centre Ground, Newlands Road, Fawley, SO45 1GA

Telephone: 02380 893603

Founded: 1935

Capacity: 2,500 (175 Seated) Team Nickname: Watersiders

Driving to the Ground



Leave the M27 at Junction 2 and follow the signposted route to Fawley (A326), then stay on the A326 past Fawley refinery then at the next roundabout take second exit (right fork) signed Gang Warily/Blackfield/Lepe, turn left at the next traffic lights and the ground is immediately on the left.

Public Transport











4 minutes

Train to Southampton Central Railway Station walk over to Wyndham Place and take the Bluestar 9 Bus to Holbury, Rollestone crossroads turn left and walk past the sports centre the ground is 200 yards down Newlands Road



Admission

Adults £5 OAP's/Students £3 Under 16's £2

Bournemouth

Ground - Victoria Park, Namu Road, Winton, Bournemouth BH9 2RA

Telephone: 01202 515123

Founded: 1875 (Bournemouth Rovers)

Capacity: 3,000 (200 Seated) Team Nickname: Poppies



Driving to the Ground



From the North and East:

Take the A338 from Ringwood and take the third exit signed A3060 Wimborne, going under the road you have just left, stay on this road passing the Castlepoint Shopping Centre and the Broadway Hotel on your right, keep straight on passing the Horse and Jockey on your left and keep to the nearside lane.

At roundabout take the first exit marked A347, pass Redhill Common on your right and the Fire Station on your left and continue on the A347 turning left at the filter with the Ensbury Park Hotel immediately in front of you, then first left into Victoria Road and then third right into Namu Road turning right at the end of the lane for the ground entrance

From the West:

Take the A35 from Poole and then take the A3049 Dorset Way passing Tower park (which is hidden from view) on your right and at the next roundabout take the second exit and the first exit at the following roundabout keeping in the outside lane. At the next roundabout (the Miller and Carter Steakhouse is on your right) take the third exit into Wallisdown Road, go through the Wallisdown shopping area and across two roundabouts before taking the first exit at the third roundabout.

You will then see the ground on your right as you approach the pelican crossing. Turn right into Victoria Avenue and then third right into Namu Road, turning right at the end into the lane that leads to the entrance.

Public Transport









12 minutes

Train to **Bournemouth Railway Station** then walk out and take the **Yellow Bus 6** bus to Talbot Road Then retrace along Talbot Road, left Frederica Road, left Withermoor Road, becomes Bengal Road and then Victoria Avenue, turn left into Namu Road and at dead end turn right for ground

Admission

Adults £5 OAP's/Students £3 Under 16's £2

Brockenhurst

Ground - Meadens Skoda Arena, Grigg Lane Brockenhurst SO42 7RE

Telephone: 07903 620495

Founded: 1898

Capacity: 2,000 (200 Seated)
Team Nickname: Badgers



Driving to the Ground



Leave the M27 at Junction 1 and take the A337 to Lyndhurst, from Lyndhurst take the A337 signposted Brockenhurst and on entering the village, turn right at Careys Manor Hotel into Grigg Lane with the ground is situated 200m on the right.





6 minutes

Train to **Brockenhurst Railway Station** then walk straight up the Avenue then turn right at the crossroads walk straight on the ground is on the left.



Admission

Adults £5 OAP's/Students £3 Under 16's £2

Christchurch

Ground - Hurn Bridge Sports Club, Avon Causeway, Hurn, Christchurch Dorset BH23 6DY

Telephone: 01202 473792

Founded: 1885 Capacity: 1,200

Team Nickname: The Priory

Driving to the Ground



Take A338 from Ringwood and leave at the junction marked Bournemouth International Airport (Hurn). At the T junction turn right and continue through the traffic lights to the small roundabout in Hurn, then turn right away from the airport exit (signed Sopley) and the ground is 100m on the right.













8 mins

Train to Christchurch Railway Station come out of station turn left into Stour Road then right into Fairmile Road and take the Morebus bus, route number X1 or X2 to The Grove then walk in same direction of travel along Hurn Road to the A338 Flyover (Blackwater Bridge) and continue to next roundabout, then turn right and ground is on right.



Admission

Adults £5
OAP's/Students £3
Under 16's £2

Cowes Sports

Ground - Reynolds Close Cowes, Isle of Wight PO31 7NT

Telephone - 01983 718277

Founded: 1881

Capacity: 2,000 (500 Seated) **Team Nickname:** The yachtsmen

Driving to the Ground

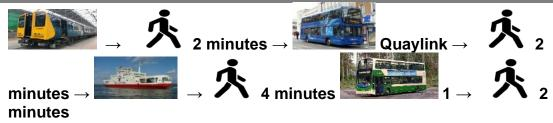




Take the M27 to Junction 5 for Southampton Airport and the roundabout take the fourth exit from the west and from the east take the first exit and at Swathing Railway Station take the left fork onto the A335 and at the Charlotte roundabout take the second exit into St Andrews Road then first right into Kingsway and before the roundabout take a left for the Red Funnel terminal. After leaving the Cowes terminal turn left then first right up Park Road for 800 yards and then take fourth right into Reynolds Close and the ground is in front of you



Public Transport



Train to **Southampton Railway Station** come out of the main entrance and walk over to Stop SF and take the **Bluestar Quaylink bus** to the town Quay on High Street then walk over to the Eastern Quay and take the **Red Funnel** ferry to West Cowes Ferry Terminal then walk

down to the opposite the Coop and take the **Southern Vectis 1 bus** to Parklands Way off Park Road then walk back a few yards and cross the road and walk up Reynolds Lane to the ground.

Admission

Adults £5 OAP's/Students £3 Under 16's £2

Fareham Town

Ground - Cams Alder Stadium, Cams Alder, Palmerston Drive, Fareham PO14 1JA

Telephone: 07930 853235

Founded: 1947

Capacity: 4,500 (450 Seated)

Team Nickname: The creeksiders



Driving to the Ground



Leave the M27 at Junction 11. Follow signs to Gosport, at the Market Street roundabout (Tesco on the right) turn left but get in the righthand lane for the B3385 Lee on Solent, then go over the old railway bridge, then turn right into Palmerston Drive, follow road past Royal Mail depot to Cams Alders



Public Transport





8 minutes

Train to **Fareham Railway Station** walk down the path on to the Avenue then turn right and cross the road at the lights and take the second left into Redlands Avenue walk down past the shops and at the church take a right into St Micheals Grove, then first left into Highfield Avenue at the bottom the ground is in front of you

Admission

Adults £5 OAP's/Students £3 Under 16's £2

Hamble Club

Ground - The Abbey Ground, Beaulieu Road, Hamble-le-Rice, SO31 4JL

Telephone - 023 8045 2213

Founded: 1969

Capacity: 2,000 (170 Seated)
Team Nickname: The monks

Driving to the Ground



Exit M27 Motorway at Junction 8 then follow signs to Hamble. Continue for about 3 miles, over the railway bridge and at the sign for the Police Training College turn right and gates to the ground are straight ahead.







8 minutes

Train to **Hamble Railway Station** walk out then take a right into Hamble Lane and walk down to the ground



Roz

Admission

Adults £5 OAP's/Students £3 Under 16's £2

Horndean

Ground - Five Heads Park, Five Heads Road, Horndean PO8 9NZ

Telephone: 02392 591363

Founded: 1887

Capacity: 1,000 (50 Seated)
Team Nickname: The Deans



Driving to the Ground



Leave the A3(M) at Junction 2 and from the north third exit and from the south first exit follows the signs to Cowplain, straight on at the next roundabout passing Morrisons on the right, then continue to the traffic lights being in the righthand lane, then turn right and continue for around 400m then turn left into Five Heads Road, with the ground is 400m on the left.











N 8 minutes

Train to **Cosham Railway Station** and take a left out of the station cross the road and go past Cosham Interchange down to King George fields and at Stop F take the **First Bus 8 Star** to Napier Road and then walk up and take a right and the ground is 400m on the left.

Admission

Adults £5 OAP's/Students £3 Under 16's £2

Hythe & Dibden

Ground - Claypitts Sports Ground, Claypitts Lane Hythe SO45 5TN

Telephone: 07796 500531

Founded: 1902

Capacity: 2,000 (120 Seated)
Team Nickname: Trees

Driving to the Ground



From Junction 2 of the M27 from the west take the third exit and from the east take the first exit take the A326 road towards Fawley. After around 5 miles take the first exit at the Applemore Roundabout then straight on at the next two roundabouts, at the next roundabout turn right then first exit at the next roundabout into Claypits Lane, the ground is on the right after 800m.











7 minutes

Train to **Southampton Central Railway Station** walk out of the main entrance and walk over to Stop SB and take the **Bluestar 9 bus** to Tesco and then walk down to the roundabout and take a left and then take the second left to keep on Claypitts Lane go straight on at the mini roundabout and the ground is first on the right after the Tennis courts and walk up the lane to the ground

Admission

Adults £5 OAP's/Students £3 Under 16's £2

Laverstock & Ford

Ground - Church Road, Laverstock, Salisbury, SP1 1QY

Telephone: 01722 326275

Founded: 1956

Capacity: 1,500 (100 Seated)

Team Nickname: lavy



Driving to the Ground



From the South take the A36 to Salisbury turn right at traffic lights for the Park & Ride by the Tesco store. Turn left at the traffic lights over the narrow bridge then take the next turning into Manor Farm Road. Take the next turning right into Laverstock Road, (do not turn left under

the railway bridge). Keep left into Laverstock village, past the Church and the Club is situated on the left-hand side directly opposite the Chinese takeaway and shop.

From the North take the A30 to St Thomas roundabout and take the first exit into Church Road the Club is situated on the right-hand side beside the Chinese takeaway and shop.

Public Transport





2 minutes →





3 —



4 minutes

Train to Salisbury Railway Station come out of the main entrance and walk to Fisherman Street cross the road and take the **Salisbury Red 1 Bus** to Blue Boar and then walk one minute to Endless Street and walk along to stop P and take the **Salisbury Red 6 Bus** to opposite The Three Schools on Church Road cross the road and take the first right up the lane to the ground on the right.

Admission

Adults £5 OAP's/Students £3 Under 16's £2

Moneyfields

Ground - Moneyfields Sports Ground, Moneyfield Avenue, Copnor, PO3 6LB

Telephone: 023 9266 5260(Club), 07766 250812(M mobile)

Founded: 1987 (Portsmouth Civil Service FC)

Capacity: 2,000 (250 Seated)
Team Nickname: The field



Driving to the Ground



Take the M3 to just outside Southampton then take the M27 then take the exit for A2030 and at the roundabout take the fourth exit onto Eastern Road then at the Recreation Ground lights take a right and then take the first right into Stanley Avenue and at the end of the road take a right then first right and at the end of Paddington Drive take a left and the ground is on the right.

Public Transport















4 mins

Train to **Fratton Railway Station** then walk 5 minutes to Talbot Road then take **First Bus 1 bus** to Essex Road, Baffins then Road then take **First Bus 2 bus** to Chichester Road and walk up to the snooker club then take a a right and walk down to the railway and then take the bridge and walk up the lane to the ground.

Admission

Adults £5 OAP's/Students £3 Under 16's £2

Pagham

Ground - Nyetimber Lane, Pagham, Bognor Regis, PO21 3JY

Telephone: 07771 810757

Founded: 1900

Capacity: 1,500 (200 Seated)
Team Nickname: the lions

Driving to the Ground



Take the A27 onto the Chichester by pass at Wyke roundabout from the west take the third exit and from the east take the first exit and straight on at the next roundabout and take the first left after the Bear Inn into Nyetimber Road and the ground is the right after about 100 yards

Public Transport











Train to **Bognor Regis Railway Station** turn right and walk to the bottom of Station Road and then take a right and then first left and walk down to Foodbank and then cross the road and turn left and walk up to the bowling ground in West Street and take the **Stagecoach South 600 bus** to the Bear Inn on Pagham Road then walk back and turn left into Nyetimber Road and the ground is on the right after around 200 yards.

Admission Price

£5 Adults £2 for OAP and Under 16

Programme

£1

Portland United

Ground - New Grove Corner, Grove Road, Portland DT5 1DP

Telephone: 01305 861 489

Founded: 1921

Capacity: 2,000 (150 Seated)
Team Nickname: The blues

Driving to the Ground



From the A35 and follow the A354 signed for Portland and go through Weymouth, after crossing the Beach Road and reaching the top of the hill on Portland, take the second exit on the roundabout into Easton Lane and turn left into Grove Road at the quarry and the ground is on the left.



Public Transport/Walking











4 mins

Train to Weymouth Railway Station their walk onto Queens Street their take a left onto Kings Street take the First in Dorset 1 bus to East Street at Grove Corner in Grove there walk back and take a right into Grove Road and walk back turn right the ground is on the left after 5 minutes' walk.

Admission

Adults £5 OAP's/Students £3 Under 16's £2

Shaftsbury Town

Ground - Cockrams Ground, Coppice Street, Shaftesbury, SP7 8PF

Telephone: 01747 852990 Founded: 1888 (Shaftsbury FC) Capacity: 1,500 (230 Seated) Team Nickname: Rockies



Driving to the Ground



From the North take the A350 and at the long row roundabout at Shaftsbury take the first exit and go straight on at the Tesco Roundabout and then first right into Coppice Street and the ground is on the right after about 100 yards

From the south take the A350 into Shaftsbury and just before the Tesco roundabout take a left and the ground is on the right after 100 yards

Public Transport/Walking











Train to Gillingham (Dorset) Rail Station and then from outside the Station take the **South West Coaches X2 bus** to The Town Hall in Shaftsbury on the High Street there walk straight on at the crossroads into Coppice Street and the ground is on the left after 300 metres

Admission

Adults £5 OAP's/Students £3 Under 16's £2

United Services Portsmouth

Ground - Victory Stadium, HMS Temeraire, Burnaby Road, Portsmouth PO1 2HB

Telephone: 07887 541782

Founded: 1962 (Royal Navy Service FC)

Capacity: 3,000 (500 Seated)

Team Nickname: RN



Driving to the Ground



Leave the M27 at Junction 12 and join the M275 to Portsmouth. Follow the signs to Gunwharf, turn right at the traffic lights into Park Road then left at the next set of lights into Burnaby Road and the entrance is at the end of this road on the right.via HMS Temeraire.

N.B. Car parking in HMS Temeraire is for Senior Club and Match Officials only on the production of a current Sydenhams League (Wessex) pass. Free car parking for players and supporters is at the Portsmouth University Nuffield car park opposite the Registry Public House - follow Anglesea Road and signs for Southsea/Ferry Terminals, go under railway bridge past lights, keeping US Rugby Stadium on your right into Hampshire Terrace and keeping right, LOOP back into Anglesey Road, go through pedestrian lights and then immediately left into the car park.



Public Transport









R minutes

Train to **Cosham Railway Station** then go out of the main entrance and at the interchange take the **Stagecoach 8 bus** and get of at HMS Nelson on Queens Street then first left into Lion Street and follow the roadto the bottom the follow it left under the railway bridge to HMS Temeriare and the ground is at the behind the buildings

Train to Portsmouth and Southsea Railway Station left out of station Commercial Road and under bridge, take footpath on right beside council offices, bear left at fork and emerge by Isambard Kingdom Brunel Pub, then left Guildhall Walk, left to stay in Guildhall Walk, cross road and pass the college, then forward onto A3 and pass the university, then right into Burnaby Road, left into HMS Temeraire and ground is behind buildings.

Admission

Adults £5 OAP's/Students £3 Under 16's £2

Division One

Promotion to Wessex League Premier Division

Amesbury Town

Ground - Bonnymead Park Recreation Road Amesbury SP4 7BB

Telephone: 07502 459151

Founded: 1908

Capacity: 1,500 (100 Seated)
Team Nickname: The blues



Driving to the Ground



Take the A345 to Amesbury and on entering the town turn left and proceed through the one-way system, when the road splits with the Friar Tuck Cafe and Lloyds Bank on the left, turn left and follow road over the river bridge and where the road turns sharp right, turn left into Recreation Road.

Public Transport





2 minutes →





10 mins

From the North take the train to **Andover Railway Station** come out of the main entrance and take the Stagecoach in Hampshire 8 bus to the Cloisters and go straight on at the crossroads into London road it becomes Church Street then just past St Marys Church take a right at the bend into Recreation Road follow the road past the cemetery to the ground which is at the end of the road.













10 mins

From the South take the train to **Salisbury Railway Station** take the **Salisbury Red 1 bus** to the Blue Boar Row and take the **Stagecoach in Hampshire 8 bus** to the Cloisters and go straight on at the crossroads into London road it becomes Church Street then just past St Marys Church take a right at the bend into Recreation Road follow the road past the cemetery to the ground which is at the end of the road.

Admission

Adults £5 OAP's/Students £3 Under 16's £2

Andover New Street

Ground - Foxcotte Park Charlton Andover SP11 0TA

Telephone: 07976 630218

Founded: 1890 (Andover St Mary YC FC)

Capacity: 2,000 (150 Seated)
Team Nickname: The Street

Driving to the Ground



Leave A303 at the Weyhill Junction (A342) and after crossing A303 take second exit at the roundabout across the face of the Premier Inn Hotel towards Ludgershall, after around ½ mile turn right into Short Lane (marked Pentons) and continue into Harroway Lane and to the T junction at the top, then turn right in to Foxcotte Lane and after ¾ mile turn left - which is still Foxcotte, at the next roundabout go straight across into the ground.



Public Transport





35 minutes

Train to **Andover Railway Station** come out of the main entrance and walk up the Station Approach and turn left onto Charlton Road under the bridge and go up to the Memorial Hospital and go straight on till the roundabout there turn right and walk up to the ground it's a 35 minutes' walk.



Admission

Adults £5 OAP's/Students £3 Under 16's £2

Andover Town

Ground - The Portway Stadium, West Portway Andover, Hampshire SP10 3LF

Telephone: 07860 150075

Founded: 1883 (Andover FC) merger Andover College and Sparsholt College to become

Town)

Capacity: 2,000 (200 Seated)
Team Nickname: The blues

Driving to the Ground



After leaving the A303 at the Weyhill roundabout on the western outskirts of Andover, travel along the Andover ring road (A343), at the next roundabout, take the first exit into the West Portway Business Park. Follow the one-way system round and the ground is on the left.



Public Transport





15 minutes

Train to **Andover Railway Station** come out of the main entrance and walk up the Station Approach and turn left onto Charlton Road under the bridge and go up to the Memorial Hospital and then turn left into Harrow Way then walk to the end and then turn right onto East Portway and walk up to the roundabout then take second left onto West Portaway and the entrance to the ground is on the right just past the sports ground on the right.



Admission

Adults £5 OAP's/Students £3 Under 16's £2

Ash United

Ground - Shawfield Stadium, Shawfields Road, Ash, GU12 6RE

Telephone - 01252 320385

Founded – 1911

Capacity: 2,500 (Seated 350)
Team Nickname: The Green Army



Driving to the Ground



Take the M25 to junction 10 and from the east take the third exit and from the west take the first exit onto A3 and just over nine miles take the left fork onto the A331 then continue onto the A31.

Then after five miles take the slip road for Canterbury/ Aldershot A331 then at the roundabout take the third exit onto the A331 then take the exit for Woking A332 then take the third exit at the roundabout and at the next roundabout at the Greyhound Pub take the first exit the ground is 500 yards on the left but take the first left into Youngs Drive for parking.

Public Transport & Walking





→ 2 mins





 \rightarrow 3 mins

Train to **Ash Vale Railway Station** then take the **Stagecoach in Surrey 3 bus** to Shawfield Road then first left into Youngs Drive the ground is on your left.

Admission

£6 for Adults,

£2 for concessions

£1 for children or free if they come in with an Adult

Programmes

£2.00

Downton

Ground - Brian Whitehead Sports & Social Club, Wick Lane, Downton, SP5 3NF

Telephone: 07900 370600

Founded: 1905

Capacity: 1,500 (200 Seated)
Team Nickname: The robins

Driving to the Ground



Take the A338 to the leisure centre (Wick Lane) is signed off the main road and is located 400 yards on the left







2 minutes –





X3 →



10 mins

Train to **Salisbury Railway Station** walk over to and take the **Salisbury red R1 bus** to Blue Boar Row and take the More bus X3 bus from Stop N to the Bull at the Headlands walk down and turn right the sign is marked "Leisure Centre"; the ground is 400 yards on the left.

Admission

Adults £5 OAP's/Students £3 Under 16's £2

East Cowes Victoria Athletic

Ground Beatrice Avenue, East Cowes PO32 6AL

Telephone: 07733 897299

Founded: 1885

Capacity: 3,000 (250 Seated)

Team Nickname: Vics

Driving to the Ground





Take the M27 to Junction 5 for Southampton Airport and the roundabout take the fourth exit from the west and from the east take the first exit and at Swathing Railway Station take the left fork onto the A335 and at the Charlotte roundabout take the second exit into St Andrews Road then first right into Kingsway and before the roundabout take a left for the Red Funnel terminal.

From East Cowes ferry terminal, follow Wells Road into York Avenue until reaching the Prince of Wales Public House. Turn at the next right into Crossways Road then left into Beatrice Avenue and the ground is on the left.





Train to **Southampton Central Railway Station** come out of the main entrance and walk over to Stop SF and take the **Bluestar Quay Link** bus to the town Quay on High Street then walk over to the Eastern Quay and take the **Red Funnel 2 ferry** to East Cowes Ferry Terminal then walk up to Wells Street outside Salisbury and then take the **Southern Vectis 5 bus** to opposite to the Price of Wales pub and take a right into Beatrice Lane and the ground is on the left 200 yards



Admission

Adults £5 OAP's/Students £3 Under 16's £2

Fawley

Ground - Waterside Sports and Social Club, 179/181 Long Lane, Holbury, SO45 2NP

Telephone: 02380 897221

Founded: 1923

Capacity: 1,500 (100 Seated)
Team Nickname: Oilers

Driving to the Ground



Leave the M27 motorway at Junction 2 and follow the A326 to Fawley and go through 7 roundabouts with the ground which is situated on the right 900 yards after crossing the Hardley roundabout.

Public Transport











Train to **Southampton Central Railway Station** walk up to Wydeham Place in the City Centre and take the **Bluestar 9 bus** to Holbury Drove Shops and its a 4 minutes' walk to the ground by walking up Holbury Drove Then retrace along Long Lane, ground on left behind cricket ground left and walk through the car park to the ground.



Admission

Adults £5 OAP's/Students £3 Under 16's £2

Fleetlands

Ground - Powder Monkey Fields, Lederle Lane Gosport PO13 0AX

Telephone: 07765 262637

Founded: 1947

Capacity: 1,500 (100 Seated)
Team Nickname: Copertmen

Driving to the Ground



Take the M27 to junction 11 and from the west take third exit and from the east take the first exit onto the A27 at the roundabout and at Tesco go into the right lane and leave the A27 and at the lights take a left onto the A32 for Gosport and go straight on at the roundabout and follow the A32 and at KFC lights turn left into Lederle Lane and the entrance to the ground is signed about 100 yards on the right with a small car park.

Public Transport











6 minutes

Train to Fareham Railway Station and from Stop Q then take the First in Hampshire E2 Eclipse Bus for Gosport and get off at BRT on Wych Lane on Henry Cort Way walk up to Wych Lane turn left and go to the end of the road then turn right into Fareham Road and take the second left in Lederle Lane and the entrance to the ground is on the right after 20 yards.

Admission

Adults £5 OAP's/Students £3 Under 16's £2

Fleet Spurs

Ground - Southwood Ground, Kennels Lane, Farnborough GU14 0ST

Telephone: 07941 005579

Founded - 1951

Capacity: 1,000 (Seated 65) Team Nickname: The Spurs

Driving to the Ground



Take the M25 then join the M3 at Junction 12 first exit from the west and third exit at the roundabout and take the M3 to junction 4A and at the roundabout take the second exit onto the A327 then take the first exit after 200 yards and then first exit at the roundabout and at the next roundabout go around it and then take the first exit into the Kennels and the ground entrance is on the left and there is a small amount of parking at the ground



Public Transport





→ 2 mins





→ 18 mins

Train to **Farnborough Main Station** then from the Ham & Blackbird Stop L take the **Stagecoach in Hants and Surrey 10** bus to Trunk Road then walk down the path to Summit Avenue then turn right walk straight past the BMW roundabout and then take the first left and walk down Kennels Lane watch this there is no path and the entrance for the ground is on the left after about 100 yards

Admission

Adults £5 OAP's/Students £3 Under 16's £2

Folland Sports

Ground - Folland Park, Kings Avenue, Hamble-Le-Rice, Southampton SO31 4NF

Telephone: 023 8045 2173 **Founded:** 1938 (Folland Aircraft)

Capacity: 1,000 (150 Seated)

Team Nickname: Nuts and bolts or plane makers

Driving to the Ground



Leave the M27 at Junction 8, from the North third exit and from the south first exit taking the turning for Southampton (East), at the next roundabout take the second exit at the Windhover roundabout follow Hamble (B3397) and straight on through two roundabouts proceed for 3 miles, on entering Hamble, Kings Avenue is on the right opposite the Harrier Public House.

Public Transport





ightarrow 13 mins

Train to **Hamble Railway Station** walk up the steps to Hamble Lane then turn right walk down the lane and then take the second right into the ground is on the left it's a 13 minutes' walk



Admission

Adults £5 OAP's/Students £3 Under 16's £2

Hamworthy Recreation

Ground: Hamworthy Club, Magna Road, Merley, Wimborne. BH21 3AP

Telephone: 01202 881 922

Founded: 1947

Capacity: 1,200 (80 Seated)
Team Nickname: Rec



Driving to the Ground



Follow the M27 on to the A31 and at Palmers roundabout beside Lidel take the first exit onto the A34 and straight on at the next two roundabouts and at the next at the Bear Cross roundabout take the third exit onto Magna Road with the ground on the right after over a mile.



Public Transport/Walking



Train to **Bournemouth Railway Station** then walk 4 minutes to the Bus Station and there take the **More Buses 6 bus** to Runnymede Avenue Top Bearwood then take a first right then

at the end of the road take a left onto magna Road walk down past the petrol Station and the entrance to the ground is 800 metres on the right.

Admission

Adults £5
OAP's/Students £3
Under 16's £2

Millbrook

Ground: Test Park Sports facility, Lower Brownhill Road, Millbrook, SO16 9BP

Telephone: 07833 255899

Founded: 2002 (merger of Bush Hill and Oakwood YC FC 2020)

Capacity: 1,000 (80 Seated)
Team Nickname: Bush



Driving to the Ground



From the West take the third exit or from the East take the first exit onto the M271 from the M27 at Junction 3 and at Junction 1 on the M271 take the signs for Lordshill A3057 and first exit at the roundabout then fourth exit at the next roundabout and at the Lidel lights just after it take a right and then first right into Lower Brownhill Road and the ground is down on the left with a small car park.

Public Transport/Walking





2 minutes –



9 or 18 —



5 minutes

Take the train to **Southampton Central Railway Station** and walk over to Central Bus Stop BS, take the **Bluestar 9 or 18 bus** to Kendal Avenue at the Saints at the old Bush Hill Ground then retace yourself and turn left at the saints pub and walk to the end and turn left into Lower Brownhill Road and the ground is on the left after 100 yards.

Admission

Adults £5 OAP's/Students £3 Under 16's £2

New Milton Town

Ground - Fawcetts Fields, Christchurch Road, New Milton BH25 6QB

Telephone: 01425 628191

Founded: 1998

Capacity: 3,000 (268 Seated)
Team Nickname: Linnets

Driving to the Ground



Leave the M27 at Junction 2 and follow the signs to Lyndhurst. Carry on this road over four roundabouts and take the next slip road, at the traffic lights turn right to Lyndhurst, go around the one-way system and follow the signs to Christchurch (A35), at the Cat and Fiddle Public House turn left and continue towards the Chewton Glen Hotel, and then first exit at roundabout A337 to New Milton, with the ground is one mile on the left.



By Mahahahaneapneap


Public Transport





→ **13 mins**

Train to **New Milton Railway Station** and a 14 minutes' walk to the ground. Turn right when you get onto Station Road then take the second right onto Whitefield Road follow down to the end at the fire station then at the mini roundabout go straight on into Old Milton Road walk past the shops till the end of the road then take a right and walk on then just past the cricket ground take the lane to the ground.



Admission

Adults £5
OAP's/Students £3
Under 16's £2

Newport (IOW)

Ground - Smallbrook Stadium, Ashley Road, Ryde, PO33 4BH

Telephone: 01983 525027

Founded: 1898

Capacity: 900 (80 Seated)
Team Nickname: Port

Driving to the Ground





Take the M27 to Junction 5 for Southampton Airport and the roundabout take the fourth exit from the west and from the east take the first exit and at Swathing Railway Station take the left fork onto the A335 and at the Charlotte roundabout take the second exit into St Andrews

Road then first right into Kingsway and before the roundabout take a left for the Red Funnel terminal

From the terminal turn left onto A3055, first exit at roundabout, then turn right onto B3330 High Park Road, left onto Great Preston Road, left onto Smallbrook Lane, then left onto Ashey Road the ground is beside the speedway track.

Public Transport



Train to Portsmouth & Southsea Railway Station and take the First Bus PR3 bus taking you to Clarence Pier Stop then walk over to the Hoverport and take it to Ryde Pier and take the Island Line to Smallbrook Railway Station then walk down the lane and then take a left and the ground is on the left beside the speedway track.

No trains on a Saturday so if it's between October and March then its bus from Ryde Island Lines 3 bus to Hayward Avenue and then a 20 minutes' walk up Smallbrook Avenue and the ground is on the left.

Admission

Adults £5 OAP's/Students £3 Under 16's £2

Petersfield Town

Ground - Love Lane Petersfield GU31 4BW

Telephone: 01730 233416

Founded: 1993

Capacity: 3,000 (350 Seated)
Team Nickname: The Rams

Driving to the Ground



Leave the M25 at Junction 10, and then from the north take the third exit at the roundabout and from the south take the first exit and merge onto the A3 Portsmouth Road and go straight on at the next roundabout then take the sign for the A272.


Continue on the A272 to the next roundabout and there take the third exit onto Ramshill and at the Petersfield Health Centre on the left take a first left then first left into Love Lane and the ground is on the right after 50 yards



Public Transport



Train to **Petersfield Railway Station** then walk out of the main entrance turn left walk up to the level crossing and turn right and go down Station Road and follow the road for Midhurst and London (M3) left and cross the road and take the path into Love Lane and follow it left to the end and the ground is on the right.



Admission

Adults £5 OAP's/Students £3 Under 16's £2

Programme

£2.00

Ringwood Town

Ground - Long Lane Ground, 155 Long Lane, Ringwood BH24 3BX

Telephone: 07732 185429

Founded: 1879

Capacity: 1,000 (100 seated)
Team Nickname: Town

Driving to the Ground



Take the A31 from the M27 and take the first left after McDonalds into to Pickett Hill and follow the road to the Elm Tree pub then take a left into Crow Lane and at the T Junction take a right into Moortown Lane then take the second left into Long Lane the ground is on the left after the allotments with a small car park.

From the west take the A31 to the Ringwood junction and at the roundabout take the third exit take the B3347, go straight on at the next four roundabouts down Christchurch Road and at the Texaco Station take the first left and then first right into Long Lane and the ground is on the left after around 200 yards.



Public Transport



Ringo 14 minutes

Train to **Bournemouth Railway Station** in come out of the main entrance and takea right at the bottom of the station Road turn right walk down the road past the roundabout and take the **More X6 Bus** to the Meeting House then take from Stance A **More 2 Ringo bus** to Lidel on Christchurch Road and go straight on past the church and go down the road till you get to Texaco Petrol Station then turn left into Moortown Road and then first right into Long Lane the ground is on the left after 200 yards

(Don't use the postcode use Long Lane on your mobiles).

Admission

Adults £5 OAP's/Students £3 Under 16's £2

Romsey Town

Ground - The Bypass Ground, South Front, Romsey SO51 8GJ

Telephone: 07824 323442

Founded: 1886

Capacity: 1,500 (100 Seated)
Team Nickname: Town



Driving to the Ground



Take junction 3 on the M27 from the east take the third exit and from the west take the first exit onto the M271 and at the roundabout take the first exit on the A3057 and at the next

roundabout take the first exit onto the A27 and at the next roundabout take the first exit with the ground on the left after 20 yards.

Public Transport





14 minutes

Train to **Romsey Railway Station** then walk out from station along the approach road and turn left onto Alma Road then walk down to the Bishop Blaize pub the turn left then walks to the Plaza Theatre then turn right and walk down to the roundabout then turn right on to the Bypass the ground is 20 yards from the roundabout up a lane.

Admission

Adults £5 OAP's/Students £3 Under 16's £2

Totton & Eling

Ground - Millers Park, Salisbury Road, Totton, Southampton, SO40 2RW

Telephone: 02380 868981 Founded: 1925 (Bramtoco FC) Capacity: 2,000 (150 Seated) Team Nickname: The Millers



Driving to the Ground



Leave the M27 at Junction 2 and take the A326/A36 exit to Salisbury / Fawley, take the first exit on to the A326 and take the ramp to Totton (Town Centre) / Ower, then turn left on to the Salisbury Road / A36 and the ground is approximately one mile on the left-hand side.



RowZ

Public Transport











minutes

Train to **Totton Railway Station** then walk out to the bottom of the Station lane turn left and take the **Bluestar X7 or 12 busses you can also take the City Red 1 bus** all take you take you to Testwood Crescent walk up past the roundabout and walk up to AFC Totton then turn right to see ground of AFC Totton, pass this on right and ground at end of drive

Admission

Adults £5 OAP's/Students £3 Under 16's £2

Verwood Town

Ground - Potterne Park Potterne Way, Verwood, BH21 6RS

Telephone: 07517 077566

Founded: 1905

Capacity: 1,200 (100 Seated)
Team Nickname: Potters

Driving to the Ground



Take M27, becoming A31 or A31 and take the exit for Ashley Heath from the west take the third exit and from the east take the first exit for Ashley Heath on the B3072 and at the roundabout take the second exit at Dorset Cars then take a right for the ground. The main car parking area is situated to the left and right of this road (after the second bend). Additional car parking is available situated to the left after you have entered Potterne Way. The social club this is where Post Match refreshments are available and invitations extended to visiting player's, officials, fans and of course, the match officials.













Train to Poole Railway Station and then walk out and go left down Serpantine Road to the Barclays building and take the second right and walk down to the George Pub and take the More Bus X6 bus to Verwood Road, Potterne Bridge, then retrace along Verwood Road, left Potterne Way with the ground at end.

Adults £5 OAP's/Students £3 Under 16's £2

Whitchurch United

Ground - Longmeadow Sports Club Webbs Farm Close Whitchurch RG28 7RB

Telephone: 07825 112677

Founded: 1903

Capacity: 1,500 (100 Seated) Team Nickname: Jam Boys



Stephen Harris

Driving to the Ground



From the south leave the A34 two miles north of Bullington Cross at slip road marked Whitchurch. Head for Whitchurch Town centre and the ground is on your right. Entering Whitchurch from any other route take the Winchester Road out of the town and the ground is on the left close to the end of the built up area.

Public Transport





9 mins

Train to **Whitchurch Railway Station (Hants)**, go up Station Approach and turn left into Evingar Road, becomes Station Road, right into Newbury Road, then take second exit at roundabout Winchester Street, and ground on left.

Admission

Adults £5 OAP's/Students £3 Under 16's £2